



ANNUAL GENERAL MEETING SATURDAY, MARCH 27, 2021 - 1:30 P.M.

In the hopes of having great fun and learning a bit of local lore, the Tavistock & District Historical Society has developed two shunpikers, two road trips, unique to our area to be launched at our *Annual General Meeting* on *Saturday, March 27, 2021.*

A Shunpiker's Click Through Time with Sherrill Calder and Bill Gladding will be part of a Virtual Meeting held through Zoom. All are welcome to join beginning at 1:30 p.m.

Tavistock - Hickson and points in between



Our trip starts at the corner of Maria and Adam Streets in Tavistock.



These gates are appropriately and affectionately known as "Pillars of the Community". In 1927 the women of the village (the Tavistock Women's Institute) went to see the men (the Village Council) with a bold plan to build an archway at the entrance to the park. Granted! Very soon events were in full motion fieldstones were donated by farmers, housewives contributed goodies for bake sales and a stone mason was hired. The fundraising bank account grew but so did the expenses. Letters were sent to former residents asking them to contribute. Tavistock roots run deep and former residents came through with donations to pay the final bills. The official opening in 1929 was a grand affair complete with Senator Rankin cutting the ribbon and a program that featured the best of the best of Tavistock talent.

To learn more check tavistockhistory.ca

- (1) Newsletters for YESTERDAY Volume 24, Winter 2013, for information about the gates.
- (2) Features for the story "Thank you, Adam Mohr" on page 1.

Proceed west along Adam Street.

This was a brand new street in 1876 when Adam Mohr, the farmer who owned the land, commissioned a survey and sold part of his land for a new housing development in Tavistock. Lots were sold by public auction, a sale so popular that one lot was sold twice. The house at 20 Adam Street has been known as "the magnolia tree house" for generations. One owner boasted that they bought the property because it had a magnolia tree in the front for her and a barn in the back for her husband. The house was a bonus.



To learn more about the neighbourhood, the house and the many owners check *tavistockhistory.ca* ... (1) House Histories, 20 Adam Street.



2

Stop at the corner of Adam and William Streets.

Close your eyes and picture the northeast corner when it was a flax mill. Flax was a major industry in Tavistock starting with the first mill built in 1867. Between 600 and 700 acres of flax was pulled each year on fields rented from the local farmers. Wages ranged from 25 cents per day for children to \$1 a day for the top pullers. The work day started at 7 am and finished just in time for supper at 6 pm.

At the mill the flax seeds were separated from the stalk. The stalks went back to the fields to rot or "ret" and then be collected again to be "skutched" at the mill.

To learn more check tavistockhistory.ca

- (1) Newsletters for YESTERDAY Volume 6, Spring 2007 for a story about the flax industry in Tavistock
- (2) Lemp Studio Collection photos. Search on "flax".

Looking across the street you'll see The Maples, once a prized family home.

This was the home of Mr. and Mrs. Fred Krug and their 9 children. Fred Krug was known as "Mr. Tavistock" for his many roles in developing our community.

This was quite the home, complete with a maid and a private tennis court. Built circa 1879 it is a fine example of the Second Empire style. The yellow brick house boasted a mansard roof with coloured slate tiles and intricate ironwork at the roofline. Many of the original elements remain today. The house was sold in 1933 and from 1948 to the present day has served as a rest home / long term care home and retirement home.



To learn more check *tavistockhistory.ca*

- (1) Newsletters for YESTERDAY Volume 18, Winter 2011, for stories about Fred Krug.
- (2) Lemp Studio Collection photos. Search on "Maples".

A SHUNPIKER'S CLICK THRU TIME - ROUTE #1

Turn left (south) on William Street. Drive to the Maplewood Sideroad and turn right (west). Continue past the stop sign at Hwy 59 and stop just past the first concession which is the 11th Line. Pull off at the side of the road at # 964855. Be careful. This is a very busy road. Remember that this is a private home so please be respectful.



This building, now a private home, was once S.S. No. 8, known in the community as Goring's School. Let's go back in time to 1885 to the very first school house in this School Section No. 8. Picture this. As you enter the log building the first sight is the big box stove sitting solidly in the center of the room. The desks are all bolted to the walls on the two sides of the building. You take your place on a moveable bench facing the wall. Miss Teeple, the teacher, calls the pupils in all 8 grades to order and the school day begins. It's important that you listen and learn. Your parents are paying 2 shillings 3 pence per month for you to attend. In today's money that would be the equivalent of \$15 a month ... a small pittance now but a huge outlay for yesterday's pioneer families.

To learn more check tavistockhistory.ca

Schools and download S.S. No. 8 - Goring's School for the full story and school pictures.
 Newsletters for YESTERDAY Volume 21, Winter 2012, for a story about Christmas Concerts at the one-room schools.

U-turns are a feature of shunpikers, sometimes because you are lost, sometimes because you overshot the mark and sometimes because that's the most expedient way to get where you are going. This is the latter. Again, be careful because Maplewood Sideroad is a busy thoroughfare. Go back to the 11th Line corner and turn right (south). Travel one concession to the Cassel Sideroad and turn left (east). Drive aways and pull off to the side of the road at the brick house #924944.



The house was once S.S. No. 15 known locally as Rockett's School.

Remember that this is a private home so please be respectful.

This is the third school known as S.S. No. 15 and the second built on this property.

Just for fun let's take ourselves back in time to schoolhouse number two built on this site in 1858. The second school was frame construction. The old records note that the walls were riddled with holes gnawed by squirrels. Even though paper was stuffed in the holes each Fall it wasn't uncommon for snow to drift in on windy wintry days. An old box stove at the back of the school seemingly could never compete with the draft and the caretaker, finding the kindling always damp, would place the wood on the stove all night to dry it out. This proved disastrous in 1885 when the kindling caught fire and the schoolhouse burned down. That wasn't the end of the problems with the second school. A well dug on the property provided drinking water but of poor quality. This was blamed on the cemetery across the road, an opinion we perhaps don't want to think too much about.

To learn more check *tavistockhistory.ca* ...

- (1) Schools and download S.S. No. 15 for the full story and school pictures.
- (2) If you are on the driving tour you may wish to stop in at the Second Freewill Baptist Cemetery just across the road. The church associated with this cemetery was organized in 1858. The last service was
- in 1916. The building was sold by auction and moved to another location.

Continue driving east to Hwy. 59 and turn right (south). At the four-way stop in Hickson turn east on to Oxford Road 8 / Loveys Street. Stop in front of # 75.

This postcard depicts the former Hickson School known as S.S. No. 6.

- It is now a private home so please be respectful.
- An account written by a student circa 1928 tells us that "the strap was used but sparingly. It was used for cheating, swearing or lying.
- They had other punishments that seemed just as severe".

Don't you wonder what those other punishments entailed?



5

LINKS

A SHUNPIKER'S CLICK THRU TIME - ROUTE #1

Continue straight ahead and stop at # 86 Loveys Street. Again, a private dwelling. You know the routine by now



This photo from the Lemp Studio Collection shows one of Hickson's iconic old buildings with a long list of good stories associated with it.

Perhaps the best and also least known story is about Samuel Goodwin Vance. The year was 1924. The place was Paris, France. The event was the Summer Olympics. Samuel Goodwin Vance, born in Hickson, was awarded a Silver Medal in Team Clay Pigeon Shooting.

Sam's parents, James and Susan, operated the General Store seen in this photo.

To learn more check tavistockhistory.ca ...

- (1) Features Section, page 1, "A Local Olympian" for the full story about Samuel Vance and his shooting successes.
- (2) Lemp Studio Collection photo # 0576 to read about the many uses for this building.
- (2) Postcards Section, search for Hickson and find a different view of this building when it was Rowe's General Store.

This part of Hickson was once a hustling, bustling, jam-packed center of activity. The area that is now an empty lot across and down just a wee bit from 86 Loveys Street was once the Hickson Train Station, the Grist Mill and T.S. Russell's Blacksmith Shop.



The new station was built in 1904. Sir Joseph Hickson was the General Manager of the Grand Trunk Railway. The station closed in 1962 and moved.



Grist mill is a term we don't hear much anymore. It was where the farmers brought grain to be ground into flour. The Hickson mill made Thistle brand.



Built by T. J. Loveys and sold to Tom Russell in 1907. It was remodelled to be a service station and repair shop before it was demolished.

To learn more check *tavistockhistory.ca* (1) Newsletters YESTERDAY Volume 30, Fall 2016. (2) Fact & Fantasy. Click on Hickson in the Table of Contents.

Just a little bit up the road by the entrance to Hickson Park is the start of the Hickson Trail. The trail was once the old train tracks. If you need a little stretch take a little walk up the trail and back. The trail is 20 kilometers long. You may want to return on a good day when you have your hiking boots on and do the whole stretch.

Continue east on Loveys Street until you come to the 13th Line (Hickson Public School by the corner) and turn left (north).

Shunpikers, like most everything else in life, are fun if you make them fun. If you think you need a little pick me up at this point on the route play some of the old-fashioned car games from your childhood. Depending upon your vintage it could be I Spy or 20 Questions or the Name Game or whatever fits your mood and your memories. Not into games? Turn up the radio and sing. Think of a song that goes with each of the spots on the shunpiker and burst forth into an a capella version. We will be coming up to the site of an old tavern so you might want to start "100 Bottles of Beer On The Wall" right now. Not a singer? Tell stories. If you don't know any good ones, make them up. Your imagination can lead you to all sorts of wonderful tales.

When you come to the Cassel Sideroad turn left (west). Continue to the stop sign at Hwy 59 and turn right (north).

A bit up the road you will pass the red-brick Trinity Anglican Church on the right (# 596682). There has been an Anglican Church (first log now brick) on this site since 1847. The first burial in the cemetery was baby Sarah Susanna Armstrong, 5 months old, in 1849.

To learn more check *tavistockhistory.ca*

(1) Features, page 3, for "The Missing Link" story.

Did you know you are driving on a stretch of road once called "The Missing Link"? The North Highway (now # 7&8) and the South Highway (now # 2) have long been well travelled official thoroughfares. It took until 1931 for the Ontario government to announce "Twelfth Line East Zorra Will Be A Provincial Highway". The Twelfth Line is now Hwy 59.




LINKS

6

STOPS

A SHUNPIKER'S CLICK THRU TIME - ROUTE #1

Continue until you come to # 596996 and stop by the side of the road. Take a moment to read the official plaque on the lawn between the big house and the small house.



Caleb Caister left his home in England and arrived in Oxford County in 1833. Three years later he took up residence at this site, clearing the land and starting farming operations on his 100 acres. By 1849. when the Woodstock and Huron Road Company was formed, Caister's Tavern was already established and ready to serve an increasing number of travellers. The 1851 census shows Caister having a one-storey log house and a household including two Irish Catholic servant girls. The log house served as both family home and tavern or inn.

To learn more check *tavistockhistory.ca* (1) Features, page 5, for the story of "Caister's Tavern" and the plaque.

Continue north on Hwy 59. Just past the bridge over the Thames River turn left onto Road 34. This is known locally as "the short road".

What is now # 537097, better known as the U-Turn Ranch, was once the home of Edward and Rachel Alles.

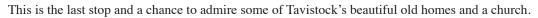
Turn right (east) at the stop sign and head into Tavistock on what will become Hope St.

When this area was first surveyed in 1819 the surveyor, Shuball Park, wrote in his field book that he found a brook and a cedar swamp at this spot. The brook has disappeared but there are still cedars in the bush.

To learn more about the first survey and Shuball Park check *tavistockhistory.ca* (1) Newsletters for YESTERDAY Volume 22, Spring 2013.

As you drive by the large and impressive Saputo Cheese operations take a minute to think about the humble beginnings on this site in 1896. Long gone are the days when it was a small but very prosperous factory. In 1896 the Tavistock Cheese and Butter factory shipped 435 boxes of cheese to London England. The first Dairy School in Ontario was held in Tavistock.

Continue to the corner of Hope Street and William Street and turn left (north). Stop at the first corner which is William and Oxford Streets.





39 William Street North In 1910 George Peppler purchased this house for \$2,700. In 1919 he sold it for \$3,800.



45 William Street North This 1905 Queen Anne-style home is the only house in Tavistock that has a name. It's called Hillcroft.



8

9

26 William Street North Look up, right to the roofline, to appreciate the architectural details of this home c. 1895.



Knox United Church (now Tavistock Bible Chapel) was well known for its religious services, Christmas Concerts and special anniversary celebrations.

To learn more check *tavistockhistory.ca* ...

- (1) Newsletters for YESTERDAY Volume 14, Spring 2010 for information on Tavistock's real estate.
- (2) House Histories for the stories behind 22 Oxford Street and 94 Hope Street West and a series of articles entitled Tavistock's Victorian Architecture.
- (3) Street Names, Part 13, for the origin of the William Street name.

That's all, folks. We hope you had a good time and learned a little bit along the way. Now it's time to head home but not before you've stopped into one of our local eateries for a coffee and a cupcake or a piece of pie or stay for a full meal and think about your next shunpiker.





Tavistock - Shakespeare and points in between

1

Our trip starts at the five corners in Tavistock. Please park your car and walk to the front of the Post Office.



Tavistock Celebrates 100 Years in 1948 (above) and 150 years in 1998 (below)



In Tavistock everything of consequence happens at the five corners, known as "the village square" in days now long gone. From celebrations marking the end of world wars to parades with marching bands for every possible occasion to special events recognizing our history and heritage, it all takes place at the spot where Tavistock got its start.

Our history is recorded in many different ways. Without question the Lemp Studio Collection over 4,000 glass negatives starting in the late 1800s showcasing people and places in Tavistock and the surrounding community ... is an unmatched resource. As you travel on this shunpiker be sure to check frequently for Lemp Studio Collection photos that may provide a slightly different or broader view or a photo of the same location but from a different era. You can search by category or you can specify a particular name or location or event. You can see the collection in either a list or a grid view.



The northeast corner is where it all began. A woodcutter in Sebastopol named Henry Eckstein heard a rumour that the railroad might be coming one mile to the south. In 1848 he moved one mile south and built a log house for use as his home and tavern. He called the new place Freiburg after his birthplace in Germany. In 1855 the name changed to Inkerman after a famous battle in the Crimean War. In 1856 the first train locomotive roared through. Shortly after, in 1857 coincident with the establishment of a Post Office, the name changed to Tavistock.

The northeast corner has seen many changes over the years. In this postcard from 1923 the curbs are being installed coincident with the road being paved.

To learn more check *tavistockhistory.ca* ...

- (1) Newsletters YESTERDAY Volume 20, Fall 2012 ... Tavistock's first businesses.
- (2) Newsletters YESTERDAY Volume 5, Winter 2006 ... Emerson Weitzel's General Store
- (3) Postcards and the related story in (3) Newsletters YESTERDAY Volume 34, Spring 2019

STOPS

A SHUNPIKER'S CLICK THRU TIME - ROUTE #2



The current Post Office location on the southwest corner was once Valentine Stock's General Store (1884-1917). At the Stock establishment, (at left) as at all the general stores, you could buy everything from rubber boots to shotgun shells. Valentine Stock was a school teacher, a merchant, a part owner in the flax business in Tavistock, an East Zorra Township Clerk and an elected Member of the Legislative Assembly of Ontario for two terms.



Business transactions of all manner have taken place at the five corners. Before the days of automobiles livestock auctions were held right on the road. This view (top right) is looking at Hope Street East and Maria Street. Seigner's Harness Shop (no longer standing) is seen in the background.

To learn more check *tavistockhistory.ca*

(1) Street Names, Part 1, for the origin of the Woodstock Street name



Without question, the most well-known building in Tavistock is the red-brick Gothic style structure that has sat proudly on the corner since 1871. Fred Krug named it The Glasgow Warehouse in 1874. In the early years it boasted a general store on the ground floor with a millinery and tailor shop above. Up to 20 people worked at the store. The grocery section was so busy that some years 3 train cars just of sugar were delivered for sale at the Glasgow Warehouse. The building housed the local post office and Tavistock's first telephone exchange. For many years it was the 5 cents to \$1 Store.

See more and learn more check *tavistockhistory.ca* (1) Newsletters - The Tavistock Mail - Volume 101

A long list of businesses have operated on Hope Street West. In this photo circa 1923 we see (from the left) George McKay's Grocery Store, Lemp's Drug Store, R.E. Appel's Jewellery Store and Hugh Hotson's Shoe Store.

Taking center stage is Tavistock's best known landmark, the fountain.



Learn more check *tavistockhistory.ca*

Newsletters - YESTERDAY Volume 31, Fall 2017 Tavistock - It Was 1917
 Features, page 2 for the story Village of Tavistock Horticultural Society 1923 - 1947



For many years the Commercial Hotel had pride of place on the northwest corner where the Hasty Market is today. Imagine pulling up to this imposing edifice in your horse and buggy. The Commercial had 43 rooms available for rent, a dining room that sat 50 guests and the services of a dentist who set up shop at the hotel every Wednesday. Of course there was an elaborate well-stocked hotel bar. Tavistock has always liked its beer. Take a close look at the flag. The owners flew the German flag ... the flag of their homeland and most of their patrons.

Learn more check *tavistockhistory.ca* ...

- (1) Newsletters YESTERDAY Volume 26, Fall 2014 ... Beer, bonnets and boxcars
- (2) Features, page 3 for the story World War 1 Ends, Tavistock Celebrates

Before you return to your car stop for a moment at the cairn in front of the Post Office. It commemorates Captain Henry Eckstein, our founder, and records the important years in the life of the village. Do you remember from earlier reading what the years represent? While the dates are important the Tavistock Crest is more meaningful. It's not a common sight these days. The Scotch Thistle represents the people from Scotland that settled in our community. The Maltese Cross signifies the immigrants from Germany. The sheaf of wheat showcases our farming heritage and the smokestack talks to our factories.

Gentes Conficinum, the slogan, tell us that we accomplish things by working together. That was true in 1909 when the Village of Tavistock was incorporated and equally true today.



Village of Tavistock

Incorporation 1909 STOPS

A SHUNPIKER'S CLICK THRU TIME - ROUTE #2



Time to get back in your car and head north on Woodstock Street. Stop at the Dental Office at 48 Woodstock Street North.

This is an interesting stretch ... some buildings long gone and some still standing. From the left: house at # 86, the original Baptist Church (now Men's Club Hall), Kalbfleisch Furniture Warerooms (now Francis Furniture), two houses (now parking lot), house # 56 still standing, Vance Meat Market and H.Yost (now Dental Office and house # 46). Henry Yost, carriage builder, bought the building in 1896 and added two additions to accommodate a new carriage and cutter showroom. Samples of his vehicles are displayed on the street.

Kalbfleisch & Schaefer Planing Mill & Furniture Factory stood cross the street in the area that is now Yantzi's Feed & Seed and parking lot. Kalbfleisch & Schaefer were the principle carpenters for Trinity Lutheran Church in Sebastopol.

In 1906 the building became Zimmerman Brothers Box Factory. Zimmermans was a multifaceted family business starting in 1868 by John Zimmerman with a stave and heading plant and expanding to include a cooperage and sawmill. There was also a shoe store, a contracting business that is credited with building 14 houses in Tavistock and the Oxford Hotel (now

> Public Library) and in later years a fox and mink ranch. The Box Factory was considered a war-time industry in WW2. A peak of 130 employees worked

55-60 hours a week turning out anti-aircraft shell boxes, howitzer boxes, boxes for TNT and other applications. The Box Factory burned in 1956. The mink ranch was developed into a major enterprise.

The house shown here was the Zimmerman family home, later the Bonnie Brae Nursing Home on the site of what is now # 55 Woodstock Street North.

To see more and learn more check *tavistockhistory.ca* ...

(1) Newsletters - YESTERDAY Volume 8, Spring 2008 ... Zimmerman's: A Family Business

Drive north on Woodstock Street to Sebastopol (no sign). Turn left (west) on Line 29 and park just around the corner by the old part of the cemetery at Trinity Lutheran Church.

In the early 1850s the Woodstock Plank and Gravel Road was built from Bell's Corners (now Shakespeare) south to Woodstock. Concessions were built east and west from this corduroy road. The first would become known as Speck Strasse or Pork Street (now Line 33) and the second was called Hessen Strasse (now Line 29) because of the many of the early immigrants that had come from the Grand Duchy of Hessen in Germany. In 1855 Sebastopol was given its name after a battle of the same name in the Crimean War.

In the 1830s most of the immigrants to this area were German Lutherans. At first they worshipped in the home of a settler. This was the first congregation of any denomination of professing Christians in Perth County. In time a simple log structure that served as a church and school was built on the northwest corner of the then unnamed hamlet, now Sebastopol.

The congregation grew and in 1855 a new church, a simple post and beam construction 60 ' x 32', was erected west of the log building. They named it St. Dreieinigkeits Gemeinde (Holy Trinity Parish). Soon a larger building was again needed. Work on the brick church that stands today began in 1882 and the church was consecrated in 1884. Shortly after, in the tall steeple that can be seen for miles, a four-faced clock was installed ... the only clock tower in Perth County on a sacred building.

By the 1880s commercial trade in Sebastopol was brisk. The hamlet had grown and boasted a wagon-maker, blacksmith, cider mill and jelly factory, a weaver, several carpenters, dressmaker, shoemaker, saddlery, school, hotel, church and parsonage. One newspaper made the bold prediction that history would record the union of Sebastopol and Tavistock, forming a rival to the city of Stratford.

Perhaps the best known name in Sebastopol, at least from an historical perspective, is Wettlaufer. Mr. and Mrs. Eckhardt Wettlaufer lived on the northwest corner. Eckhardt (1845-1919) was a farmer, woodworker, wagonmaker and cider maker. The earliest known crokinole board to date was built by Eckhardt as a fifth birthday gift for his son, Adam, who was born in 1871. The family remembered that it hung on a bedroom wall, rarely used.







LINKS

LINKS

To learn more check *tavistockhistory.ca*

(1) Newsletters - YESTERDAY, Volume 34, Spring 2019 ... Wettlaufer cider mill

(2) Fact & Fantasy for information about Sebastopol

(3) Postcards


Before you leave Sebastopol take a walk into the cemetery. In the first row you'll spot a small tombstone with two poppies on it in front of three maple trees. The tombstone reads:

THESE TREES WERE PLANTED IN LOVING MEMORY OF CLARENCE KALBFLEISCH FRANCIS WEITZEL ALFRED KINGSLEY WHO GAVE THEIR ALL FOR KING AND COUNTRY 1939 - 1945

Each of these men, soldiers all, were killed in action in World War II and buried overseas.

For more information please check *tavistockhistory.ca* ...

(1) Veterans. Search by surname. (2) Features, page 2 for the story D-Day — June 6, 1944



Turn around in the church parking lot, return to the corner and turn left (north) on Road 107 towards Shakespeare. As you approach Shakespeare stop at the South Easthope Township Cemetery, # 3901, on the right-hand side of the road.

In the very first row of the cemetery you will find a small tombstone with the name Charles Shakespeare. No dates, just the name. Charles was a foundling baby. One cold night in January in the 1860s a traveller passing by a hotel driving shed heard a baby crying. He found the baby in a manger. George Brown, the postmaster, and his wife gave the baby a home. The little boy needed a name. They called him Charles after the owner of the hotel and Shakespeare after the village. Little Charles died a few months later and was buried in the Brown family plot. The Presbyterian Church now stands on the property where the hotel and driving shed once stood.

Continue north to the traffic light in Shakespeare and hope you get there just as the light turns red to best see the building shown below.

The second building on the northwest corner used to be the Shakespeare Post Office. It's seen here all draped in bunting in recognition of Queen Victoria's death in 1901.

Turn left (west) onto Hwy 7&8 and continue to the Shakespeare Cairn which is on the right just past house number 2234A&B





Hail to the Pioneers of North Easthope.

The names on the cairn are predominantly Scottish ... Campbell, McTavish, Stewart and more. But not all. The early settlers came from different homelands with different customs. They quickly learned to work together to carve out a new life.



Shakespeare today is known as "the antiques capital of the world". You may wish to stay and browse a bit, enjoying the little shops. Or you may elect to head on to the next shunpiker destination.

Turn left (east) out of the parking lot, right (south) on Galt Street, left (east) on William Shakespeare Drive and right (south) at the stop sign to be back on Road 107. Continue south to Line 33 which is the first concession and turn left (east). Stop just around the corner.

Hands up if you knew you were parked in what was once called Balaclava. For a brief time in the 1870's and 1880's this was a thriving little settlement. There was a hotel, a cooper, some houses and a nearby church. If you know your history you will easily connect up Balaclava with Sebastopol and Inkerman (Tavistock) ... all battles in the Crimean War.

A SHUNPIKER'S CLICK THRU TIME - ROUTE #2

Continue to St. Anthony's Roman Catholic Church which is # 1956 on the left (north) side of the road.

Nestled at the bottom of a knoll on "Pork Street" is the oldest Roman Catholic Church in Perth County. St. Anthony's is a gem of early architecture. Its walls were built of field stones carried from nearby fields and the lumber for the hand-hewn altar, wide-planked floors and sun-bleached pine pews were all wrested from the primeval forest. Erected in 1863, the simply-designed edifice has one entrance and three large windows on each side. A delicate, fan-shaped transom rises like a sun above the double doors and a steeple is topped with a stark, black wrought-iron cross of interlocking hearts. The stone church replaced a log chapel that was built there in 1839 on a plot of land gifted by local parishioner and farmer, Joseph Dietrich. Few Roman Catholics ever lived in South Easthope and services ceased in 1871. St. Anthony's is now part of the Avon-Thames Catholic Family of Parishes.



7

To learn more check *tavistockhistory.ca* ...

(1) Features - St. Anthony's among-the-tiger-lilies - assorted stories from various sources.



Continue east on Line 33 to Road 104 and stop on the corner.

The building on the northwest corner, # 3802, was once S.S. No. 2 South Easthope, known locally as Hartleib's School. "I remember going to my first Christmas concert. Ooh! What excitement. We went in a sleigh. A whole load of people and when we got to the school, more people. Wall to wall people. Everybody was there and the costumes and the recitations and the singing and Santa Claus. In later years they dressed up one of the Trustees with white whiskers and a red suit but that night I was sure there really was a Santa Claus. Who else would have a present for each child if it was only a brand new pencil or a comb and a Christmas package with an orange and candy and nuts." ~ *Memories from Carl Niebergall, a student at Hartleib's*.

8

To learn more check *tavistockhistory.ca* (1) Schools ... download S.S. No 2 - Hartleib's School

Turn right on Road 104. Continue to the stop sign at Perth - Oxford Road and turn right (west) towards Tavistock.

You are entering Tavistock on Hope Street. Stop at The Renaissance building #199.

As you approach the 15th Line you'll spot a Home Hardware store and several homes. This corner is locally known as Yantziville. Why? For many years pretty much everyone who lived here either was a Yantzi or was related to a Yantzi or worked at Yantzi Building Supplies on the corner.

 Bandward

 Bandward

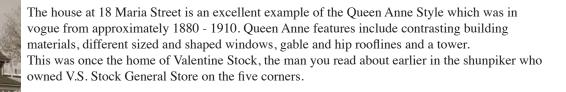
A woollen mill was established on this site in 1868. The bestknown owner was J.G. Field. In 1903 the mill produced 12,000 pairs of socks a week. Production dramatically increased during WWI when a contract was signed with the US government for socks for the US Army. That contract kept the mill running day and night for six solid months. The woollen mill closed in 1987.

LINKS

6

To learn more check tavistockhistory.ca ... (1) Fact & Fantasy

Continue west on Hope Street and at the five corners traffic light turn left (south) onto Maria Street. Stop at the corner of Maria and DeCew Streets in front of the Tavistock & District Historical Society building # 37.



35 Maria Street as it appeared on a postcard in 1923.

The postcard showcases the Tavistock Public Library, a Carnegie Library opened in 1917, along with Tavistock's first Fire Hall and the village's one- cell jail. The Historical Society building (formerly the Public Utilities Commission building) had not, as yet, been built. The Tavistock Fire Brigade was formed in 1911.





The Tavistock Milling Company at 45 Maria Street

The history of the Tavistock Milling Company dates back to 1886. The history includes several setbacks (fires) and many successes. For many years the flour mill ran 24 hours a day; served as the market for all wheat grown within a 25-mile radius of the village; shipped coast to coast in Canada and had an export business to Scotland.

The Adam Ratz home at 9 Decew Street was built in the early 1890s.

Mr. Ratz was a long-time owner of the Tavistock Milling Company. In the days before hydro in Tavistock the mill generated sufficient steam to heat and light the Ratz home by means of steam lines laid underground.

- To learn more check *tavistockhistory.ca*
- (1) Newsletters Tavistock Mail Volume 102
- (2) Newsletters YESTERDAY Volume 15, Fall 2010, for the story of the libraries in the village
- (3) Newsletters YESTERDAY Volume 17, Fall 2011, for the story of the fire brigade in 1911





This is the last stop on our shunpiker. If it's a nice day you might want to spend some time in Queen's Park. If so, drive to the next corner and turn left through the gates.



The Tavistock and District Historical Society 37 Maria Street, Tavistoc, Ontario, Canada NOB 2R0 www.tavistockhistory.ca

That's all, folks. We hope you had a good time and learned a little bit along the way. Now it's time to head home but not before you've stopped into one of our local eateries for a coffee and a cupcake or a piece of pie or stay for a full meal and think about your next shunpiker.



LINKS